

# 38TH & CHICAGO RE-ENVISIONED (PREVIOUS PROJECT)



# Project Background

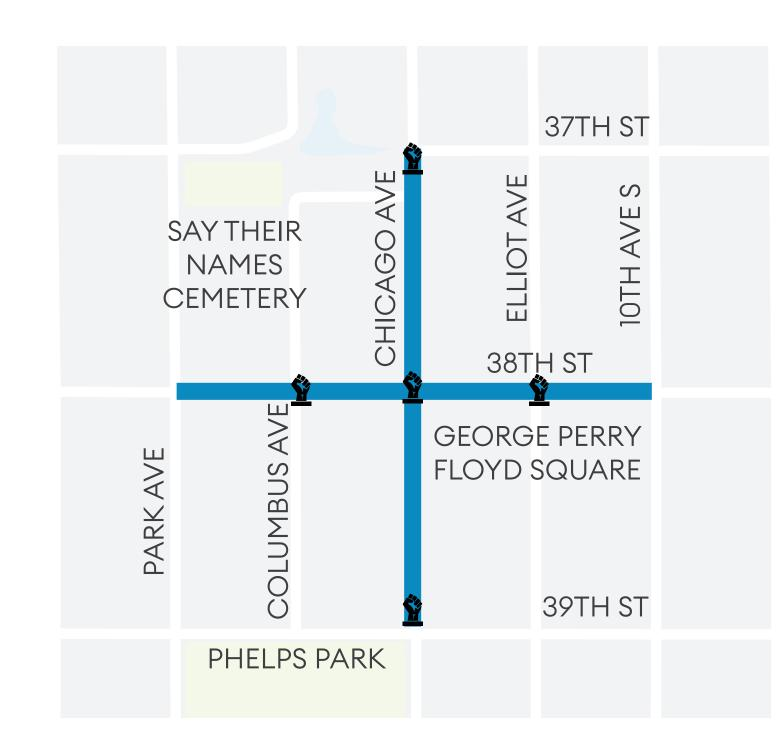
On May 25, 2020, George Floyd was murdered by a Minneapolis police officer at the intersection of 38th and Chicago, now known as George Perry Floyd Square. Since his death, the area has become a gathering space for racial healing and reflection. Minneapolis Public Works plans to reconstruct the intersection after conducting a community engagement process to re-envision the intersection.

The streets of 38th Street East and Chicago Avenue South were built in phases between 1957 and 1963 and have exceeded their useful life. Residents and businesses have also faced access challenges while traveling in the area given the expansive memorials and artworks. Given the age and condition of the streets, as well as evolving uses within the space, a reconstruction is necessary to support a reenvisioned intersection.

## **Project Intent**

- This project sought to balance transportation needs with the intersectionality of justice, healing, place making and culture.
- Public Works and community stakeholders evaluated a range of options that represent transportation, utility, and community-centered public realm needs.
- The reconstruction project includes the entire public right-of-way, new sidewalks, ADA pedestrian ramps, pavement, curb and gutter, lighting, and utility improvements.
- This work considered and explored the integration of METRO D Line bus rapid transit, and other transit routes.

### Project Area



## **Existing Photos**





# Engagement and Design Goals

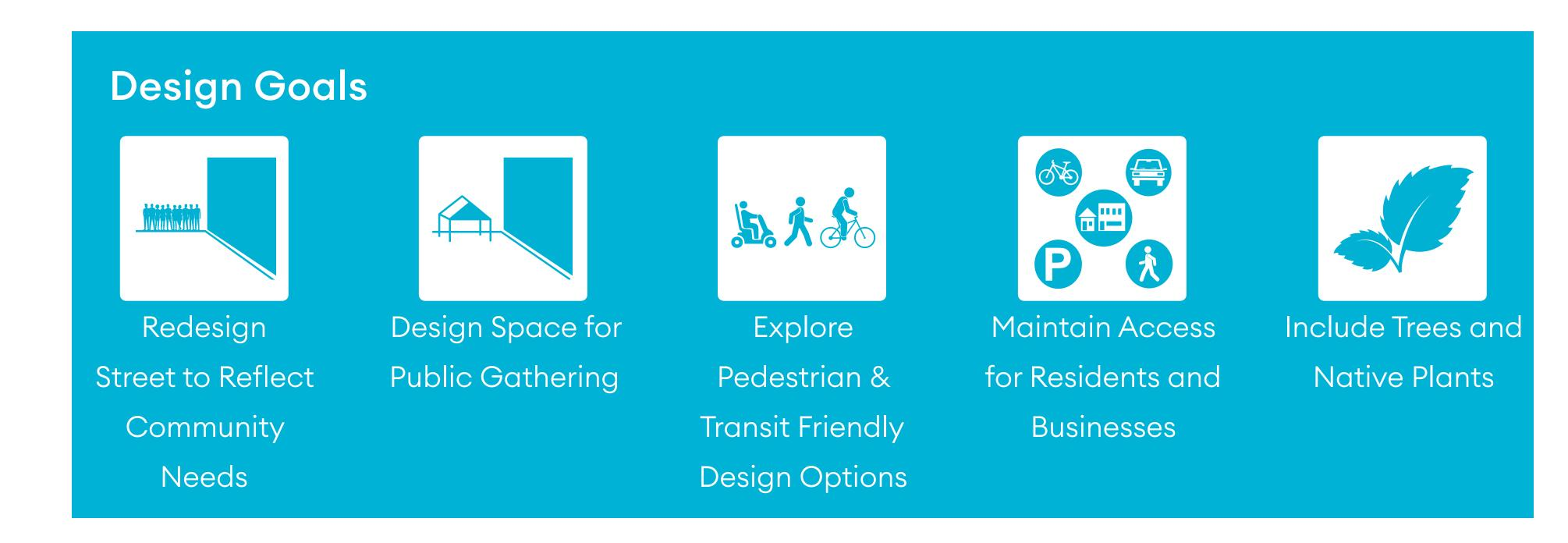
#### **Engagement Process**

The engagement process recognized a strong desire for an intentional, robust, and honest community engagement. The initial engagement goals established a need for community stakeholders to provide input and influence the development of the design concepts for 38th and Chicago.



#### Design Process

Design concepts are used to spatially allocate the public Right of Way (ROW) for people who may be traveling by foot, bike, vehicle, or transit and incorporate how people access homes, businesses, and public spaces such as parks. The community engagement and design process produced a framework for consideration of multiple concepts of how the roadways of 38th and Chicago can be designed.





# 38TH & CHICAGO RE-ENVISIONED (PREVIOUS PROJECT)



# Design Themes that Emerged from Engagement

- 1. Community Safety: Community Safety continues to be a critical concern expressed among community stakeholders. There are differing perspectives regarding what public safety means, but there is consensus that community stakeholders want to explore options for improving safety.
- 2. Social Justice: Justice, anti-racist investments, atonement, and healing are common comments expressed by community stakeholders. The murder of George Floyd ignited a global awakening of the inequalities that exist in this country and world, and the intersection of 38th and Chicago continues to be an important place for the voices of community stakeholders who want continued social justice improvements.
- 3. Respect & Memorial: Although stated in a variety of ways, one of the most recurring comments included ensuring the future George Perry Floyd Square functioned well for users while still respecting the social movement and pain that occurred there.

- 4. Community Gathering: Feedback from the community included prioritizing community gathering space within George Perry Floyd Square.
- 5. Economic Vitality: The economic health of businesses within the 38th & Chicago area continues to be a common concern raised by community stakeholders. The pandemic, murder of George Floyd, subsequent civil unrest and the closing and reopening of the intersection have all severely impacted local businesses.
- still many different viewpoints as to what types of transportation should be allowed within George Perry Floyd Square, ranging from a pedestrian-only mall to a fully re-opened intersection with full vehicle access.
- 7. Design that Promotes Healing: Community members asked for a design that promotes healing. The square should promote healing from the murder of George Floyd, the impact to the immediate community, and the larger social implications of police violence and racism.

## Draft Design Principles For Future Concept Development

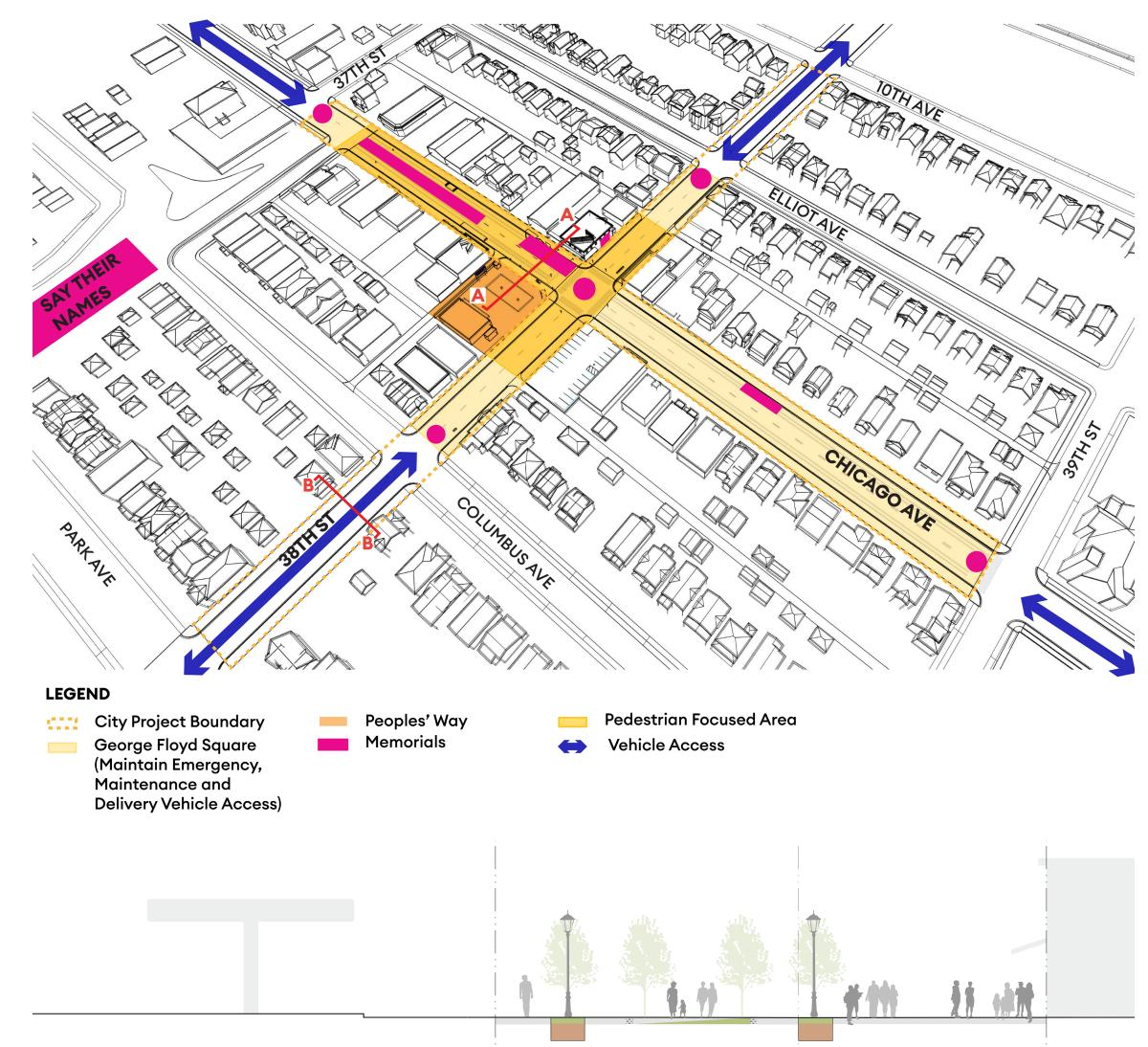
Development of the design for the public realm right of way will continue into 2024 and 2025. Out of the previous work a design framework has been established that will allow greater exploration of design options. Below are draft design principles that will be further refined during the George Floyd Visioning work in 2024.

- 1. The concept layout for the right-of-way design (street infrastructure) should be a part of a cohesive vision for George Floyd Square.
- 2. Acknowledge that George Floyd Square is a sacred place no vehicular and transit access will be constructed on the place where George Floyd was murdered.

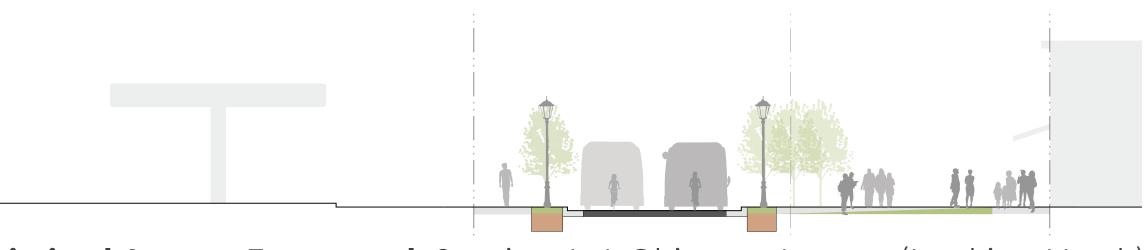
- 3. The public realm will be an inclusive place for people to gather safely.
- 4. Maintain access for businesses and residents within the square to allow for delivery, maintenance, and emergency response vehicles.

Note: Expanding the authority for cities to create pedestrian malls was included in the City's Legislative Agenda and Policy Position for the 2024 legislative session (2023-01047) and the City has recently testified in support of bills that were introduced in Senate and House subcommittees.

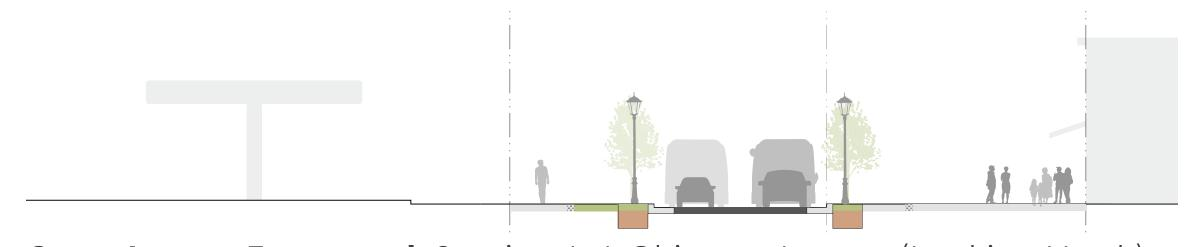
# Design Framework



Closed Access Framework Section A-A Chicago Avenue (Looking North)
Pedestrian mall, with access for emergency, maintenance and delivery vehicles.



**Limited Access Framework** Section A-A Chicago Avenue (Looking North) Pedestrian, bicycle and transit mall, with access for emergency, maintenance and delivery vehicles.



Open Access Framework Section A-A Chicago Avenue (Looking North)
Open to all modes, safe and accessible gathering spaces for pedestrians will be integrated.



**Typical** Section B-B 38th St (Looking West)
Section west of GFS, will be refined to integrate into existing network and the intersection at Chicago Ave.

Based on the design themes that emerged from previous community engagement, three different right-of-way frameworks were developed for consideration and future design development. The frameworks will be explored for technical viability to align with the George Floyd Visioning work that will be conducted in 2024.

## **Design Considerations**

- Community Gathering locations
- Integration with the vision for the Peoples' Way site and memorials
- Vehicular access and routing
- Transit access and routing
- Bikeway accommodations
- Extent of pedestrian only zone
- On-street parking locations
- Streetscape enhancements
- Landscape design and locations
- Traffic calming and safety treatments

## Design Requirements

- No vehicular or transit vehicles on the location where George Floyd was murdered
- Provide access for emergency response, maintenance, and delivery vehicles
- Provide access for business and residential properties
- Meet Stormwater Management requirements
- Meet American with Disabilities
   Act (ADA) and Public Rights-of Way Access Guidelines (PROWAG)
   design requirements

# GEORGE FLOYD SQUARE VISIONING (CURRENT PROJECT)

# Southside History

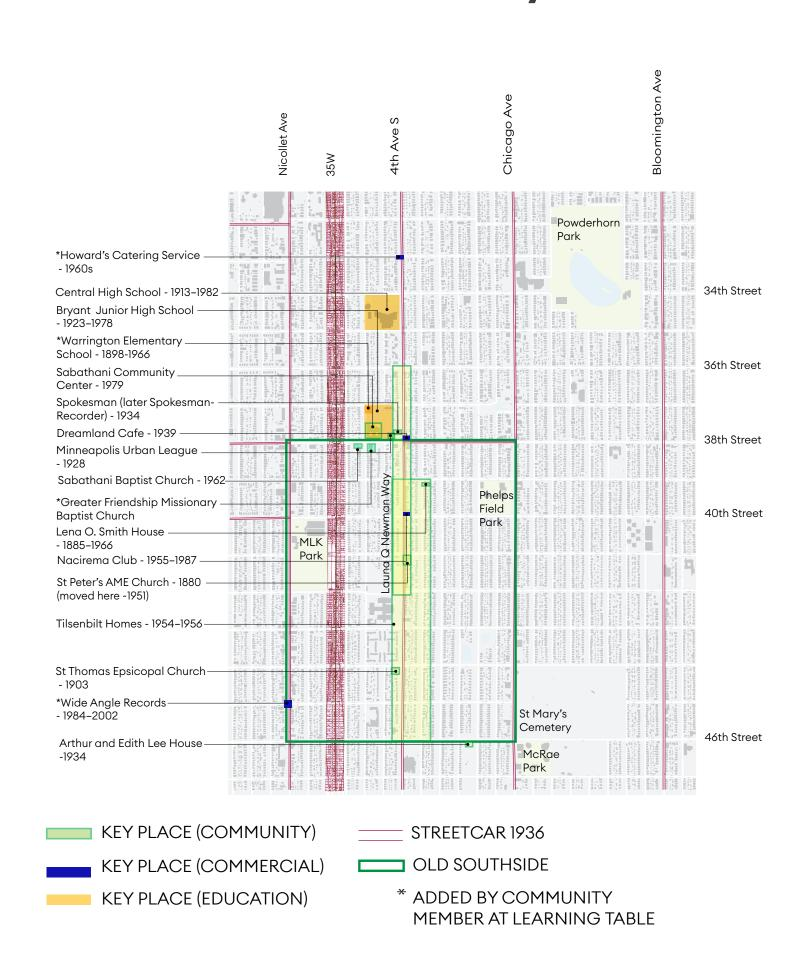
In the early twentieth century, restrictive housing covenants in deeds discriminated against African Americans and segregated communities in Minneapolis to live in limited areas. By the 1930s, one of the City's three distinct African American neighborhoods developed on the Southside, between East 34th and 46th streets and from Nicollet Avenue to Chicago Avenue. The intersection of East 38th St and 4th Ave South was the center of the African American business district, with over 20 African American owned businesses from the 1930s to the 1970s.

In 2015, planning work for "future of East 38th Street" began with a focus on preserving African American history and advancing long-term, generational wealth including both home and business ownership on the Southside of Minneapolis. This work evolved over the years and in 2019 **Thirty-Eighth**Street THRIVE, a strategic development plan was initiated and formally adopted by City Council in 2021.

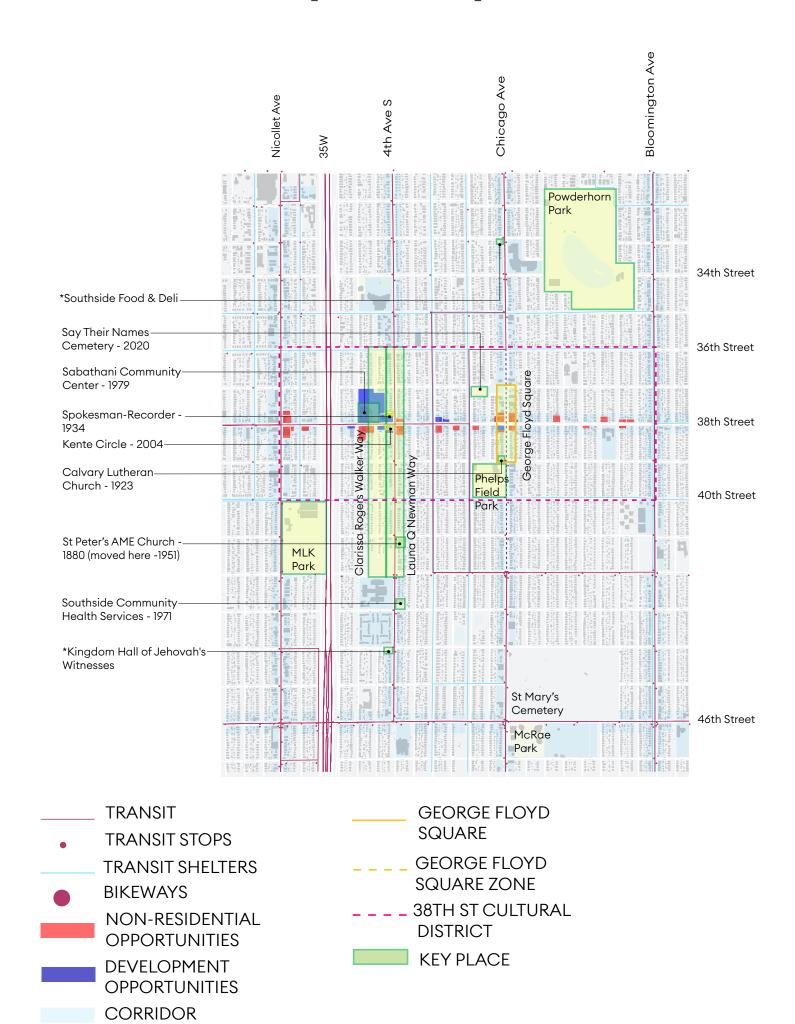
### The Murder of George Floyd

On May 25, 2020, George Floyd was murdered by Minneapolis police officers at the intersection of 38th St and Chicago Ave. His murder set off a series of worldwide protests in opposition to police killings of Black people in the United States. These protests began at this intersection and due to the large amount of people in the intersection, it was soon closed to vehicular traffic to maintain the safety of the visitors and protect the area from damage. The area has since become a gathering space for personal memorials, offerings, events, community healing, and reflection. The City reopened the intersection to vehicles in June of 2021. The Mayor and City Council formally changed the commemorative street name to "George Perry Floyd Square" on May 20, 2022.

## **Historic Community**



### **Community Today**



# The Project Elements

The George Floyd Square Community Visioning process will outline a shared vision for George Floyd Square and critical priorities for its growth. It will include the following elements:

- Community values guiding the vision for George Floyd Square.
- Future use and ownership of the Peoples Way.
- Locations, goals, for future memorials and clarifying the City's role in these memorials.
- Right-of-way infrastructure design and operational needs that are integrated into the future vision for George Floyd Square.

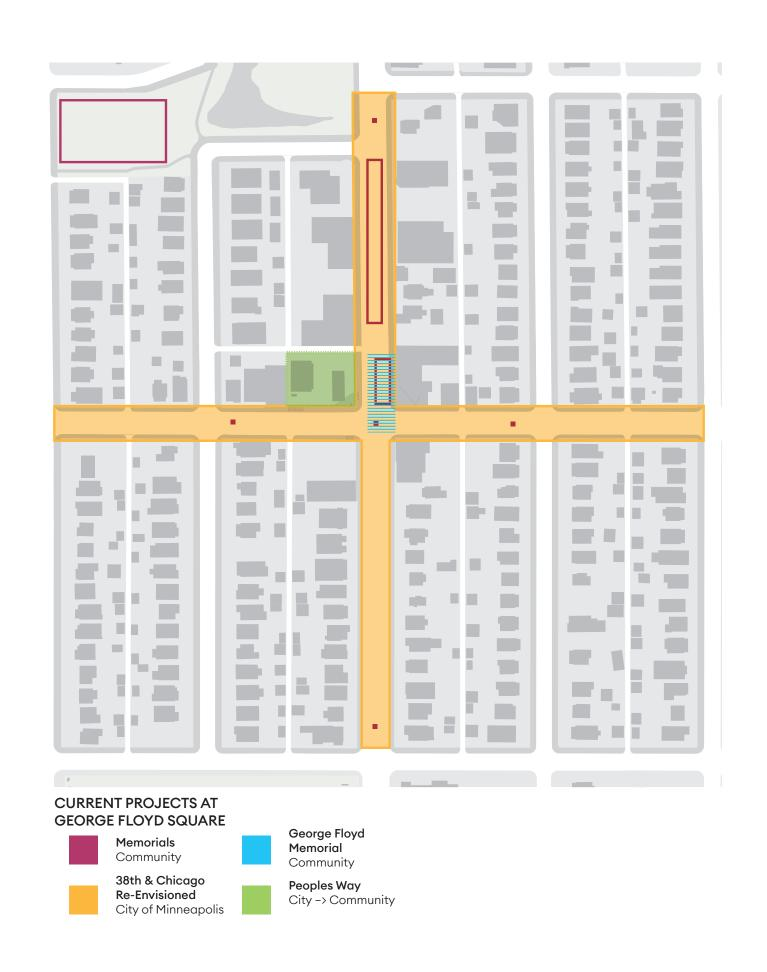
#### **Engagement Team and Activities**

The visioning process will be led by 4RM+ULA and the Cultural Wellness Center. Both groups specialize in developing culturally based solutions to community challenges.

A series of visioning workshops are planned throughout 2024 to better define:

- The important racially and culturally centered values that should be the foundation for the future of George Floyd Square.
- The criteria for the future use of the Peoples Way site and a community-centered owner.
- The places to preserve for a future memorials process and clarify how the City can support this future process.
- A concept layout for the streets and sidewalks that aligns with the future use of the Peoples Way site and accommodates memorials within the public right-ofway.

#### Project Elements Map



## **Engagement Timeline**

February 2024

Project Initiation
March 2024
Dinner Dialogue
April 2024
Visioning Workshop #1

June 2024
Visioning Workshop #2
July 2024
Visioning Workshop #3
August 2024
Visioning Workshop #4
September 2024
Visioning Workshop #5
October 2024
Dinner Dialogue

December 2024
Final Report