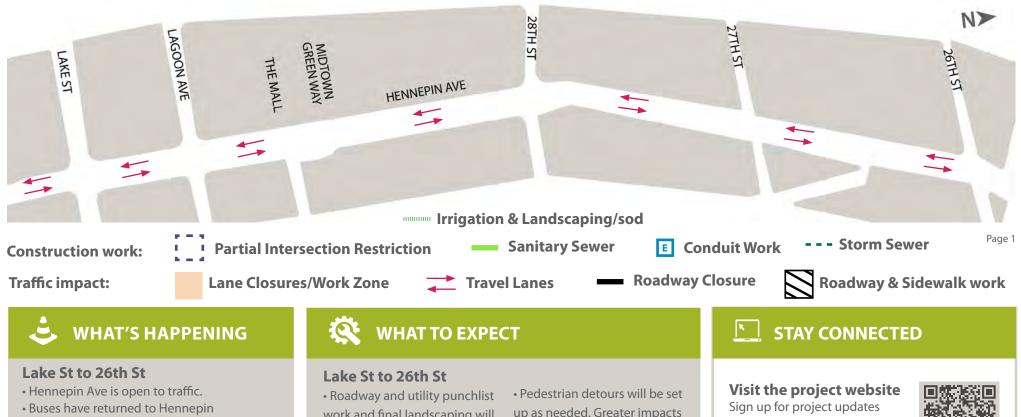
(W Lake St. to 26th St)

July 13- 19, 2025





- There will be misc. work in the area during the spring months
- Misc. punchlist work will continue

work and final landscaping will occur in the spring months. This will require periodic short term closures of the bus/ parking lane during the day. Cross streets will at times be reduced to 1-lane. • Parking lanes will be closed at certain locations on side streets.

Business access will remain

open during the construction.

up as needed. Greater impacts can be expected at intersections where work is occurring.

on the project website.



Minneapolismn.gov/ government/projects/ hennepin-ave-s/

CONTACT US Adam Hayow, Project Engineer - Public Works S 612-673-2172 Sadam.hayow@minneapolismn.gov

(W 26th St. to Douglas Ave)

July 13- 19, 2025





🕹 WHAT'S HAPPENING

26th St to Douglas Ave

• Roadway construction has begun. This work includes removals, sawcutting, grading, storm sewer work and water service

replacement

• Hennepin is closed from Douglas to 24th. Work is continuing on concrete curbs and sidewalks

🕅 WHAT TO EXPECT

26th St to Douglas Ave

• Roadway & Utility work using heavy equipment will increase noise, vibration, and dust in work areas and sidewalks.

• Cross streets will at times be reduced to 1-lane or closed to traffic.

• Parking lanes will be closed at certain locations on side locations.

• Business access will remain open during the construction. • Pedestrian detours will be set up as needed. Greater impacts can be expected at intersections where work is occurring.

• Traffic Delays in the area, closures, and detours.

Visit the project website Sign up for project updates on the project website.

STAY CONNECTED



<u>Minneapolismn.gov/</u> government/projects/ hennepin-ave-s/

CONTACT US Adam Hayow, Project Engineer - Public Works 6 612-673-2172 @adam.hayow@minneapolismn.gov

(W Lake St. to Douglas Ave.)

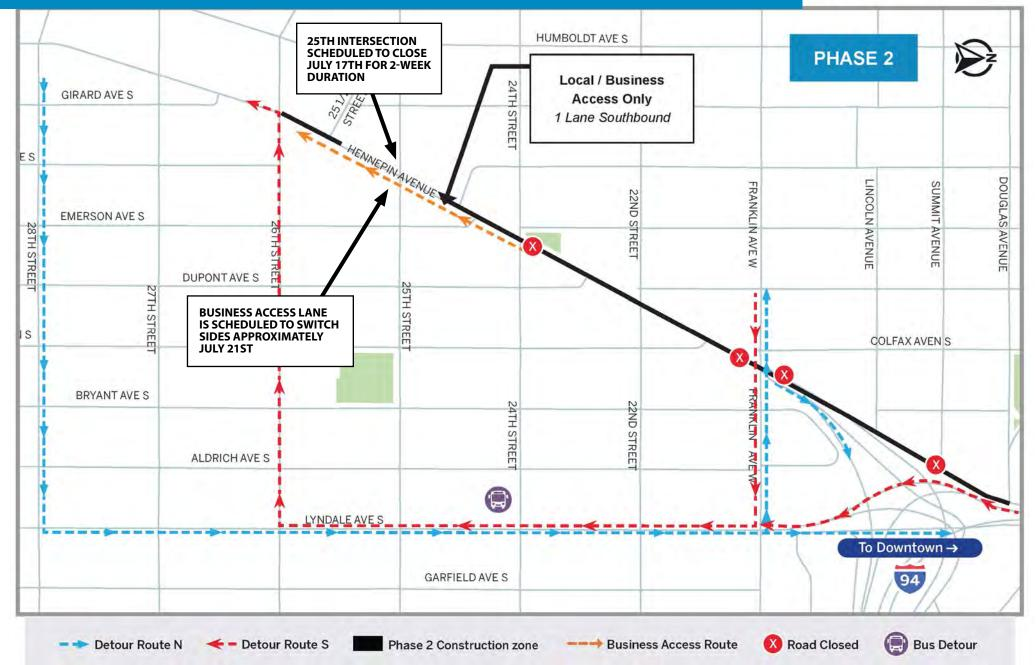


| STREET BLOCK | PROJECT RELATED WORK | ANTICIPATED ROAD/PEDESTRIAN RESTRICTIONS | | | | |
|----------------------------|--|--|-------------------------|-------------------------------------|---------------|---|
| | | TEMPORARY PED RAMPS | PARKING RESTRICTIONS | TWO LANES OPEN (5-9 AM + 3-7 PM) | ONE LANE OPEN | NOTES |
| Lake St. Intersection | | | | | | |
| Lake St Lagoon Ave | Punchlist | | | | | |
| Lagoon Ave Intersection | | | | | | |
| Lagoon Ave -29th St. | Punchlist | | | | | |
| 29th St. Intersection | | | | | | |
| 29th St 28th St. | Punchlist | | | | | |
| 28th St. Intersection | | | | | | |
| 28th St 27th St. | Punchlist | | | | | |
| 27th St. Intersection | | | | | | |
| 27th St - 26th St. | Punchlist | | | | | |
| 26th St. Intersection | | | | | | |
| 26th St25th St. | Sidewalk work, Irrigation and topsoil installation | х | Х | | X | Single Business access lane south bound |
| 25th St. Intersection | CLOSED FOR Pavement removal and storm sewer work | x | X | | | CLOSED |
| 25th St - 24th St. | Sidewalk work, Irrigation and topsoil installation | X | x | | x | Single Business access lane south bound |
| 24th St. Intersection | | x | x | | | |
| 24th St 22nd St. | Sidewalk work | | x | | x | Closed |
| 22nd St. Intersection | Electrical work | X | x | | | |
| 22nd St Franklin Ave. | Concrete curb work | | x | | | Closed |
| Franklin Ave. Intersection | | | x | | | |
| Franklin Ave -Lincoln Ave. | Watermain testing | | x | | | Closed |
| Lincoln Ave. Intersection | | х | x | | | Closed |
| Lincoln Ave Summit Ave. | | | x | | | Closed |
| Summit Ave. Intersection | Watermain offset | х | x | | | Closed |
| Summit Ave Douglas Ave. | Watermain offset | | x | | | Closed |

(W Lake St. to Douglas Ave.)

Detour Routes July 13- 19, 2025

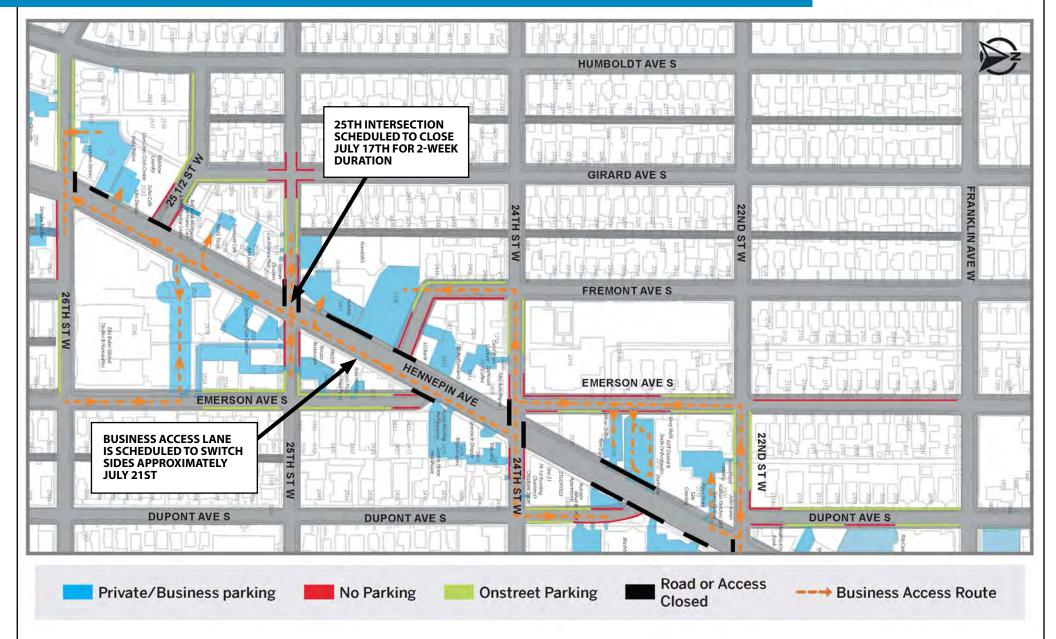




(W Lake St. to Douglas Ave.)

Business Parking / Access July 13- 19, 2025

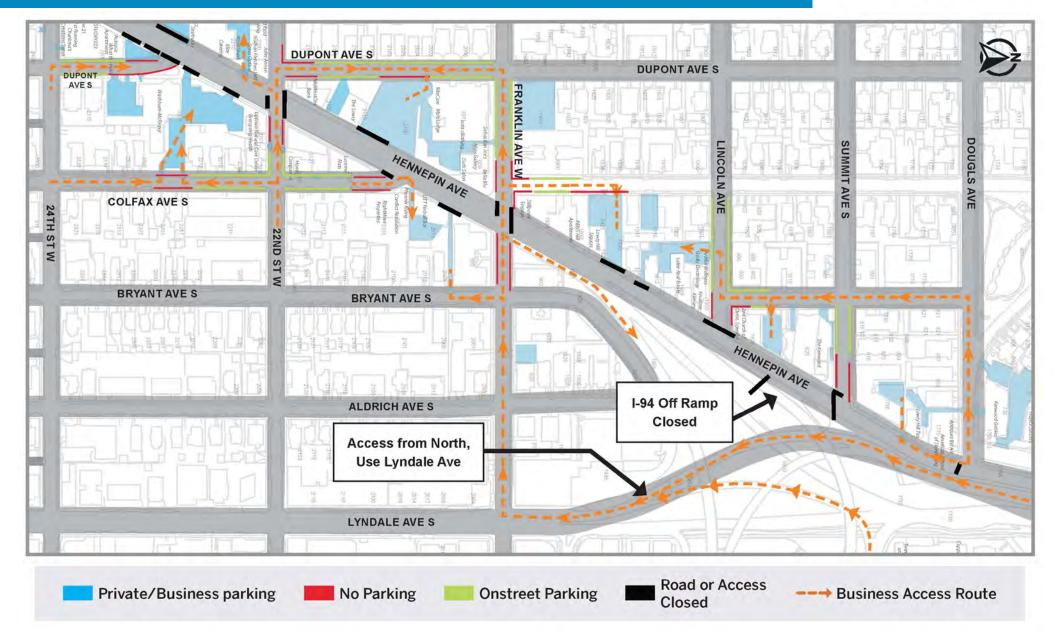




(W Lake St. to Douglas Ave.)

Business Parking / Access July 13- 19, 2025





Fremont Ave South Sewer Repair

Dear Resident,

We're reaching out to let you know about a sewer repair project planned for your neighborhood. Work is expected to begin around **July 14, 2025**.

A sanitary sewer pipe under Fremont Avenue South is broken. Fixing it is important to protect public health and keep our sewer system running properly.

What to Expect

The project will last about **two months** and will affect people living, working, or traveling near **Fremont Avenue South and West 26th Street** close to the Ella Baker Global Studies & Humanities Magnet School. We will do our best to maintain on-street parking as much as possible.

Map of the project area on Fremont Ave South.

Construction noise
Road closures and detours

• Heavy equipment in the area

During this time, you may notice:

We understand this can be disruptive and truly appreciate your patience while we make these important repairs.

What We're Doing

Our crews will:

- Replace broken sewer pipes and maintenance holes
- Use trenchless construction, when possible, to reduce digging
- Excavate at three locations to reach the damaged parts
- Install erosion control to help protect the environment

Stay Informed

To learn more or get updates during construction, visit our project webpage: www.minneapolismn.gov/government/projects/vacated-fremont-ave-sewer

If you have questions, you can email the project manager, Henneh Kota, at Henneh.kota@minneapolismn.gov.

Thank you for your understanding and support as we improve this important part of our city's infrastructure.

Sincerely,

Henneh Kota | Engineer | City of Minneapolis Public Works Surface Water and Sewer | Henneh.kota@minneapolismn.gov





(W Lake St. to Douglas Ave.)







(W Lake St. to Douglas Ave.)








(W Lake St. to Douglas Ave.)







(W Lake St. to Douglas Ave.)







(W Lake St. to Douglas Ave.)







(W Lake St. to Douglas Ave.)







(W Lake St. to Douglas Ave.)



