

BRYANT AVENUE RECONSTRUCTION

KICKOFF AND EXISTING CONDITIONS REVIEW

April 2020









AGENDA

- Project background, goals, and schedule
- Existing conditions
 - Street design and usage
- How you can participate





COMMUNICATION IN CHANGING TIMES

- All project communication will be virtual or over the phone
- Project website
 - http://www.minneapolismn.gov/cip/futureprojects/ bryant-ave-s-reconstruction
- Virtual open house; May 12th, 7-8pm
- Virtual neighborhood meetings







WHAT IS THE BRYANT AVENUE RECONSTRUCTION PROJECT?

Opportunity to reimagine our right-of-way





WHY ARE WE RECONSTRUCTING?

- 60-year-old infrastructure
- Many people using the street in many different ways










PROJECT SCHEDULE



What is concept design? The basic elements of the street

CITY + TECHNICAL + STAKEHOLDER = CONCEPT DESIGN






CITY + TECHNICAL + STAKEHOLDER = CONCEPT POLICY + ANALYSIS + FEEDBACK = DESIGN

GUIDING POLICY









Minneapolis declares climate emergency

O December 13, 2019 / City of Minneapolis

City demands massive mobilization to address climate change

Minneapolis has declared a climate emergency that demands a massive-scale mobilization to halt, reverse and address the consequences and causes of climate change. This declaration recognizes that climate change is already affecting people's lives, health, livelihoods, and access to food and shelter with record heat, extreme storms and wildfires, droughts and floods, and other destructive effects in Minnesota and worldwide.





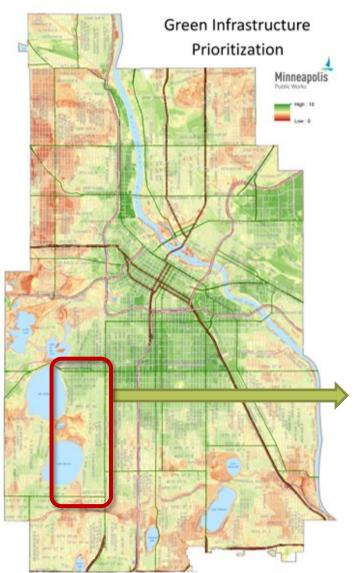
PROJECT GOALS

MINNEAPOLIS PUBLIC WORKS GOALS FOR THE PROJECT INCLUDE:

- Improve pedestrian safety, access, and comfort
- Create an All Ages and Abilities bicycle connection in the area
- ✓ Support existing and future transit service in the area
- Use green infrastructure to collect and treat stormwater runoff
- Accommodate business deliveries and customer access.







Use green infrastructure to collect and treat stormwater runoff

Bryant Ave Corridor









BLOCK BY BLOCK APPROACH



50%











50%












EXISTING CONDITIONS







WHO USES BRYANT AVENUE?







EXISTING STREET DESIGN

Bryant Avenue has two traffic lanes and two parking lanes, one in each direction. There are sidewalks on both sides of the street, and some blocks have boulevard space.

The total public right-of-way is 60 feet, but the space used today is only 55 feet.





EXAMPLE ENCROACHMENTS











CURRENT BICYCLE INFRASTRUCTURE

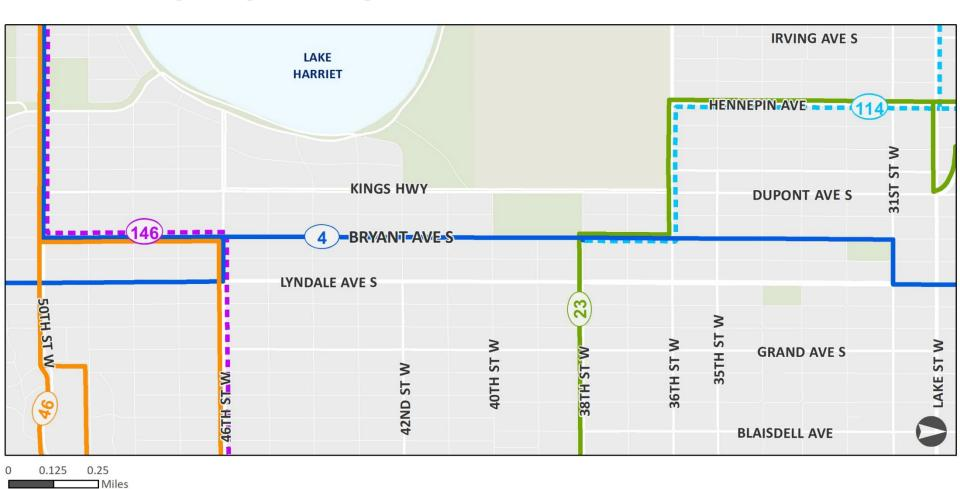








TRANSIT SERVICE

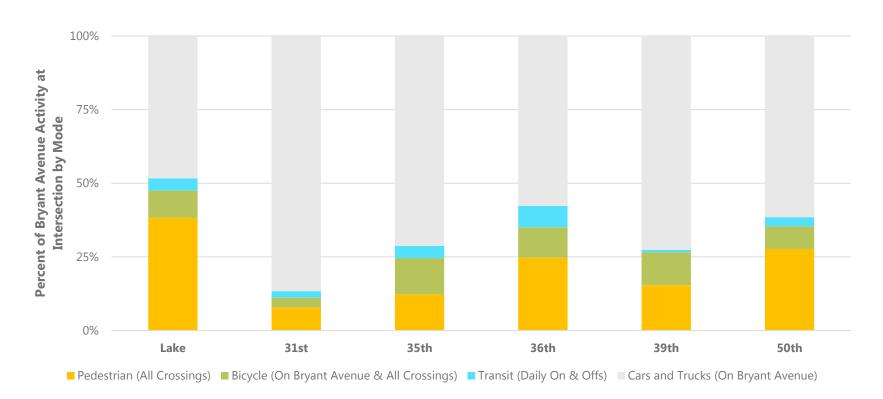






ACTIVITY BY MODE

Many people are walking, biking, and taking transit on Bryant Ave S. At some intersections in the corridor, people using these modes make up 50% of the activity on Bryant Avenue.



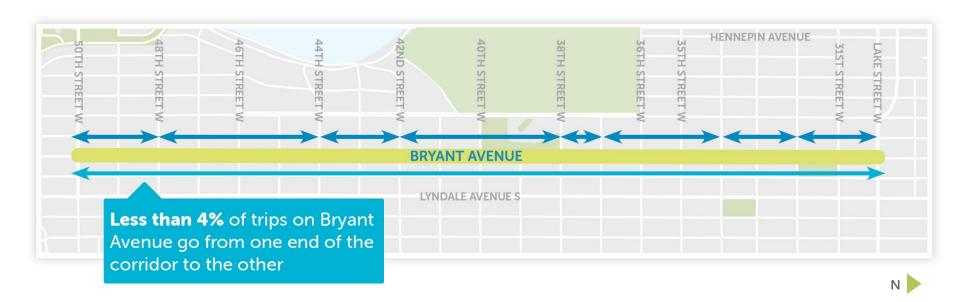




TRAVEL PATTERNS

People driving on Bryant Avenue make short trips

They stay on Bryant Avenue for a block or two before turning onto another local street for their exact destination







SPEED TRENDS

Nearly 25% of all vehicles on Bryant Avenue are travelling above the posted speed limit of 30 MPH.

- Between 32nd St and 33rd St:
 26% of vehicles travel above 30 MPH
- Between 38th St and 39th St:
 12% of vehicles travel above 30 MPH
- Between 44th St and 45th St:
 42% of vehicles travel above 30 MPH
- Between 46th and 47th St:
 39% of vehicles travel above 30 MPH





CRASH TRENDS

Bicycle and pedestrian crashes are overrepresented on Bryant Avenue.

 Citywide, 8% of all crashes involve a bicycle or pedestrian. On Bryant Avenue, that number was slightly higher, with 13% of all crashes involving a bicycle or pedestrian.

The vast majority of all crashes on Bryant only result in property damage between two vehicles.

 Parked vehicle crashes were most common, followed by angle crashes (i.e. not head-on, rear-end, or sideswipes), and rear ends.

Bicycle and pedestrian crashes are infrequent but troubling.

 Although there were fewer bicycle and pedestrian crashes than other types, when these crashes did occur, they more frequently resulted in injury.

PARKING








PARKING STUDY RESULTS

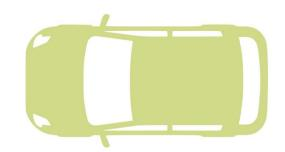
HOW MUCH PARKING IS THERE?


783 existing parking spaces on Bryant Avenue between Lake St and 50th St

618 existing spaces on the adjacent side streets between Colfax and Aldrich

Corridor wide, on average, about half of the available spaces on Bryant Avenue and the side streets were occupied during the busiest time of the week (Saturday evening).











PARKING STUDY RESULTS



HOW YOU CAN PARTICIPATE







- Provide your feedback on the project through our survey at:
 - www.surveymonkey.com/r/bryantave
 - The survey will be available until June 1, 2020
- Feedback map





UPCOMING CONVERSATIONS

- Virtual open house 7-8pm on May 12, 2020
 - Live Q&A
- Virtual neighborhood meetings
- Additional community conversations and open houses will be scheduled into the summer and fall

QUESTIONS?

Liz Heyman, Senior Transportation Planner 612.673.2460 or Bryant.Ave.Reconstruction@minneapolismn.gov

Trey Joiner, Associate Transportation Planner 612.673.3614 or Bryant.Ave.Reconstruction@minneapolismn.gov

