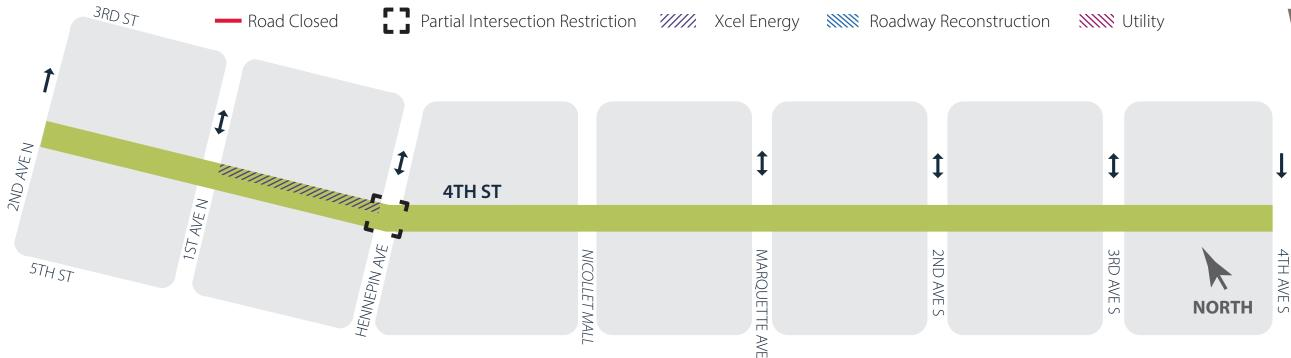
4TH STREET reconstruction project





WHAT IS HAPPENING

- Utility work has begun, starting with Xcel Energy working on a utility vault at the NW corner of 1st Ave. N and Hennepin Ave. Xcel Energy will be staging and occupying lanes between 1st Ave. N and Hennepin Ave. This work is anticipated to be complete before roadway reconstruction resumes.
- Roadway reconstruction between Hennepin Ave. and 4th Ave. S is substantially complete. Crews will be returning in these blocks to review past work, make any necessary repairs and complete final restoration work.
- Beginning in May, Xcel Energy will be completing vault work in the sidewalk area on 4th St. between 3rd Ave. S and 4th Ave. S in front of City Hall.
- Removal and reconstruction of 4th St. between 2nd Ave. N and Hennepin Ave. will begin on April 11, weather permitting. During reconstruction, the roadway will be closed to all vehicle traffic between 1st Ave. N and Hennepin Ave. No local vehicle access will be maintained on this block.
- The roadway between 2nd Ave. N and 1st Ave N will be reconstructed one half at a time, starting with the north half, and will be closed to through traffic. Local vehicle access will be maintained.

WHAT TO EXPECT

- During roadway construction, 4th St. will be closed to through traffic between 2nd Ave. N and Hennepin Ave. Local access to driveways will be maintained between 2nd Ave. N and 1st Ave. N.
- Pedestrian access will be maintained on the roadway throughout construction. Be aware of your surroundings when walking on the sidewalk and biking in the roadway.
- Expect additional noise, dust, and vibration as crews complete work.

updates:

Email the project team: info@4thstmpls.com

concerns:



Construction Update Vol. 47 | Mar 25, 2022

STAY CONNECTED

There are multiple ways to get information including email updates and ongoing stakeholder meetings. Visit the project website for more information and to sign up for project

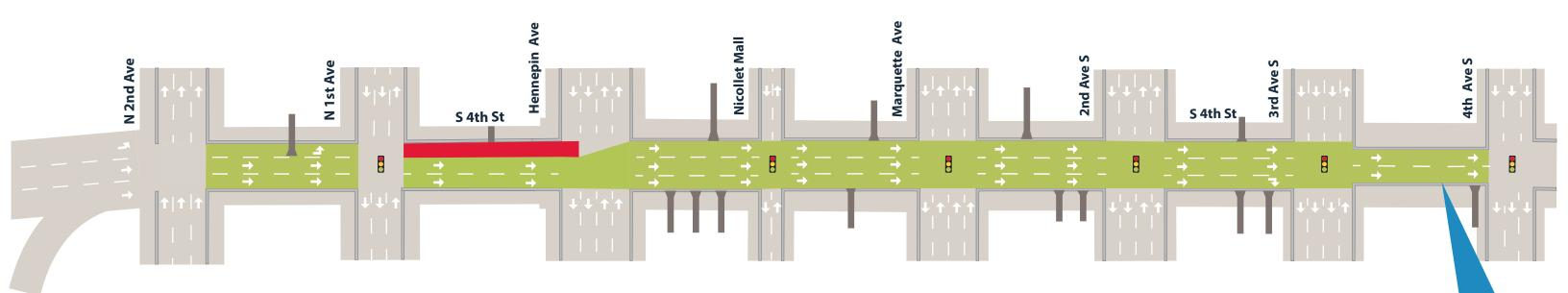
www.minneapolismn.gov/government/projects/fourth-st-n-and-s/

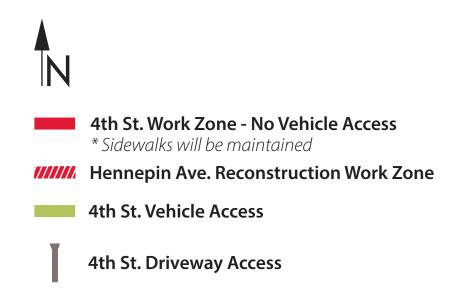
Contact the project hotline with questions, comments or (612) 412-9774





4th St. Local Access Map – 4th St. from 2nd Ave. N. to 4th Ave. S.







Improved crossings at intersections



Wider sidewalks and rain gardens

Map not to scale



Completed work between Hennepin Ave and 4th Ave. S



Landscaped planting beds and new trees



Two-way bike lane





Block-by-Block Work Summary

March 28 – April 1

4TH STREET BLOCK	PROJECT RELATED WORK	ANTIC
2nd Ave. N. Intersection		
2nd Ave. N. to 1st Ave. N		
1st Ave. N. Intersection		
1st Ave. N. to Hennepin Ave.	Xcel Energy utility work	Partial lane restri
Hennepin Ave. Intersection	Xcel Energy utility work	Partial intersection
Hennepin Ave. to Nicollet Mall		
Nicollet Mall Intersection		
Nicollet Mall to Marquette Ave.		
Marquette Ave. Intersection		
Marquette Ave. to 2nd Ave. S.		
2nd Ave. S Intersection		
2nd Ave. S. to 3rd Ave. S.		
3rd Ave. S. Intersection		
3rd Ave. S. to 4th Ave. S.		
4th Ave. S. Intersection		



ICIPATED PEDESTRIAN RESTRICTION

NOTES

trictions

tion restriction